Incredible India - Introduct	Lesson 1: Where in the world is India and what do we already know?	
Independent research links Maps: PDF <u>https://bit.ly/3jkzlLi</u> PPT <u>https://bit.ly/3ljNri5</u> Google Earth: <u>https://bit.ly/3hzKRSz</u>	Video links Introducing India: <u>https://www.youtube.com/watch?v=q3iy6MhQ</u> <u>Ngl</u>	
Task 1 & 2- Use your own knowledge to create a mind map showing what you already know about India. Now watch the Introducing India video and add any more information in a different colour.		
Task 3- Using the link to the maps, write a geographical description of the location of India.		
Task 4- Looking at the results of the questionnaire, what 2 questions have you chosen to research? Were the majority of people questioned correct or not?		
Task 5- Now you have chosen your 2 questions, you must draw 2 DIFFERENT types of graphs to present the data.		
Graph 1:	Graph 2:	
Task 6- Using your graphs you have completed above, describe and explain people's general knowledge of India. Is it correct? Why do you think this is the case?		

# Human and physical features

https://www.3dgeography.co.uk/geography-

Google Earth: https://bit.ly/3hzKRSz

## Lesson 2: What are the human and physical features of India?



Independent research links 3D Geography – India:

of-india



Video links Human & physical features: <u>https://bit.ly/2YEznFT</u>

Physical Geography is about the Earth's natural features (mountains, weather, rivers, etc.) Human Geography is about how human activity affects or is influenced by the earth's surface (cities, roads etc.)

Task 1: Using the links above, complete the below table with all the human and physical features you can spot in India. **Human Features Physical Features** Physical: Task 2 & 3: Using the maps, complete your own Himalayas, Thar desert, River Ganges, Bay of map with the human and physical features Bengal, Indian Ocean, The Godavari River, listed. The Mahanadi River, The Arabian Sea Human: Use a red dot to locate and label the major cities: New Delhi, Kolkata, Mumbai, Bangalore, Bhopal, Srinagar, Chennai Task 4: Using the map you have just created, you must describe AND explain why these features are found where they are.

#### Lesson 3: What is the Monsoon Season and how does it impact India?



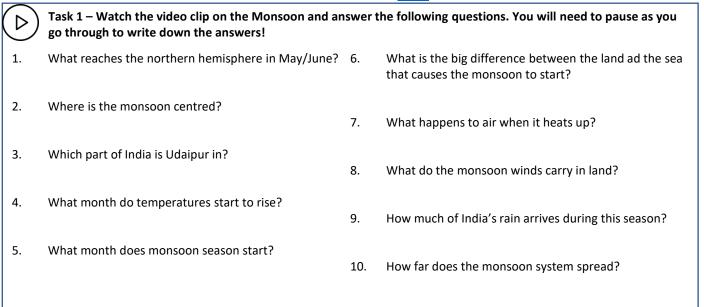
#### Independent research links The Monsoon: https://bit.ly/31yFy0j

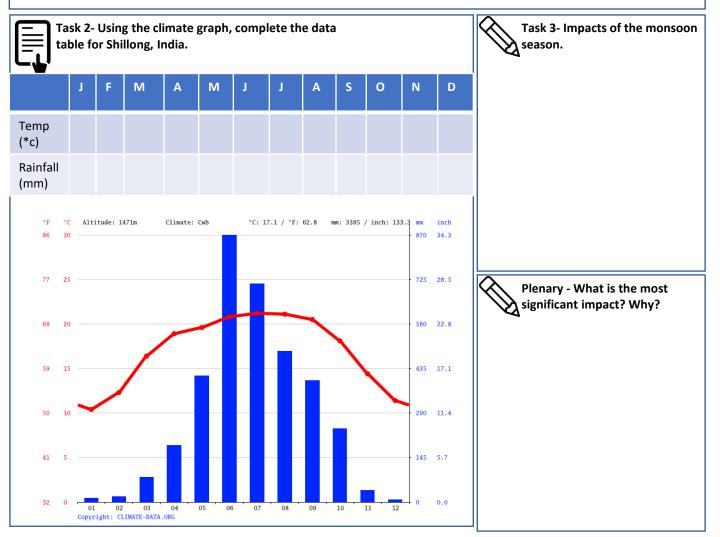


**Monsoon Season** 

#### Video links

The Monsoon: https://www.youtube.com/watch?v=s1nRsGc **QSJY** 





## Globalisation in India

Lesson 4: Has globalisation been positive or negative for India?

## >) Video links

Globalisation: https://www.youtube.com/watch?v=ZNejKHKSbl0



Task 1 – What is your definition of globalisation?

Task 2 – Using the interviews, complete the following table.		
Individual	Positive impacts of globalisation	Negative impacts of globalisation
Hotel manager		
Call centre supervisor		
Steel fixer		
Property developer		
Taxi driver		

Task 3: Use the washing to put the people in order from most to least happy. Most happy Why have you put them in this order? Justify your answer with facts!

Task 4 – Overall, do you think globalisation is a positive or a negative thing for India? You must give evidence to justify your answer.

## India's global importance

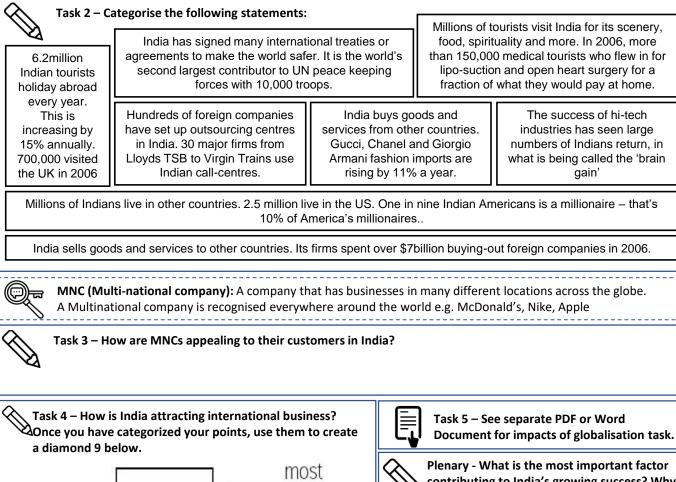
Lesson 5: How has globalisation impacted India's importance in the world?

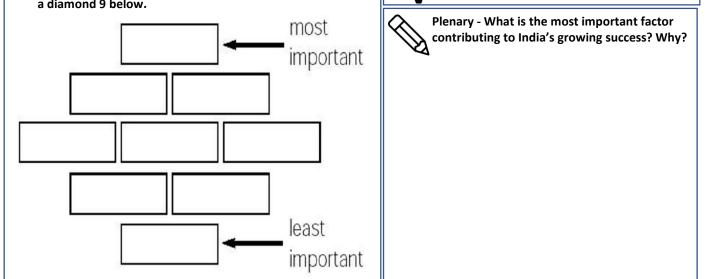


Video links

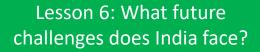
India's importance: https://www.youtube.com/watch?v=zD4-a186x64







### Future challenges





#### Video links

Rural to urban migration: <u>https://www.youtube.com/watch?v=FXmOJ-fYMyc</u> Kevin McCloud: Slumming It (Episode 1): <u>https://www.youtube.com/watch?v=Im0tHRs9Bng</u>



Task 1 – Describe and explain the changes in the Indian population since 1950.

Task 2 – Mind map the impacts of this population change.

**Rural to urban migration** is the movement of people from the countryside to the city areas of a particular country.

Task 3 – Watch the video and then explain what issues arise from mass rural to urban migration.

Task 4 – Time to focus on Mumbai – write a geographical description of where in India Mumbai is situated.

The formal economy has workers that have legally binding contracts, regulations in the work place and pay tax to the government, for example, office workers, police officers, teachers.

**The informal economy** is often low pay, no regulations of security, contract and do not pay any tax to the government. These people are often self-employed, for example, street venders and traders working within a slum area.

Task 5 – Watch the video and then explain what some of the main issues are about living in the slum area.

Plenary - What is your opinion on the slum? What is their quality of life like? Think about it from their perspective rather than your own. Do you think the slum is a problem? If you do, who is the slum a problem for?